North Coast Region

Venturer Social Camp - Nov 2024

Mission Statement

Our mission is to bring Venturer Scouts together for a fun and enriching social experience, blending adventure with camaraderie. Through canoeing on the Clarence River, mountain biking in Bom Bom State Forest, and exploring the vibrant Jacaranda Festival in Grafton, we aim to create a memorable camp that fosters friendships, teamwork, and a shared love for the outdoors.

This social camp is designed to not only challenge and develop our Venturers' skills but also to celebrate the joy of being together, exploring new places, and making lasting connections in a supportive and dynamic environment.

Summary

The upcoming Venturer Social Camp is designed to provide Venturer Scouts with a blend of adventure, skill development, and cultural enrichment. Set in the picturesque Clarence Valley region, the camp will feature a series of outdoor activities and immersive experiences aimed at enhancing both personal and group capabilities while fostering a deeper connection with nature and community traditions.

Objectives

Skill Development: Focus on building and refining Outdoor Adventure Skills (OAS) in paddling, riding, and hiking. Scouts will gain practical experience in challenging environments that encourage both personal growth and team cooperation.

Cultural Immersion: Engage with local traditions and history, particularly through participation in Grafton's Jacaranda Festival, offering a unique opportunity to appreciate and celebrate the region's cultural heritage.

Adventure and Exploration: Explore diverse landscapes, from the flowing Clarence River to the trails of Bom Bom State Forest, ensuring a well-rounded outdoor experience that challenges physical and mental endurance.

Community Engagement: Foster a sense of community among Venturer Scouts while interacting with local festivities, enriching their understanding of the local culture and environment.

Canoeing on the Clarence River

Experience the natural beauty and challenge of canoeing on the Clarence River, one of Australia's premier paddling destinations. Rising in the Border Ranges and flowing towards the Coral Sea, this 394-kilometer river offers a range of canoeing experiences. With over 24 tributaries, the river features diverse landscapes and waters, from gentle currents to exciting whitewater stretches.

Venturer Scouts will have the opportunity to explore the river while honing their paddling skills. The journey along the Clarence River provides numerous opportunities to meet Paddling Outdoor Adventure Skills (OAS) requirements, all while surrounded by breathtaking scenery, including large river islands and diverse wildlife.

Whether paddling through the tranquil stretches near Grafton, this adventure promises both skill-building and unforgettable experiences.

Mountain Bike riding Bom Bom State Forest

Discover the thrill of mountain biking in Bom Bom State Forest, where Venturer Scouts can develop and expand their Riding Outdoor Adventure Skills (OAS). This state forest offers around 30km of flowing single-track trails that cater to beginners, making it the perfect location for riders of all skill levels. The trails are designed to be easy-going, but they become more technical as you pick up speed, offering an exciting challenge for those looking to push their limits.

The trails feature a mix of hard-packed surfaces and pea gravel, ensuring that riders stay engaged and alert throughout their ride. The primary trail type is cross-country, with some connecting fire roads adding variety to the journey.

Jacaranda Street Hike

Embark on a vibrant and colourful adventure with the Jacaranda Street Hiking experience during Grafton's iconic Jacaranda Festival. Venturer Scouts will have the unique opportunity to explore the town's purple-hued streets, marvelling at the beauty of over 1,700 jacaranda trees in full bloom. This hike isn't just a stroll through picturesque scenery; it's an immersive experience in the heart of Australia's longest-running floral festival, celebrating its 90th anniversary this year.

As you hike through Grafton's transformed streets, you'll witness the town's rich history, where the first jacaranda trees were planted in the 1880s as part of a beautification project. Many of these trees have thrived for over a century, creating a mesmerizing purple canopy that drapes the town in a surreal and enchanting atmosphere.

During the hike, Venturers will be able to engage with several aspects of the Jacaranda Festival, including:

• **Festivities and Entertainment**: Explore vibrant parades, live performances, and market stalls that showcase local culture and the best of Clarence Valley produce.

- **Cultural Experiences**: Participate in the River Dreaming program, a celebration of shared culture, performance, music, and dance by the Traditional Custodians of the Clarence Valley.
- **Food and Dining**: Savor local delicacies at the festival's various food hubs, food vendors and the Whiddon Jacaranda Afternoon Tea.
- **Nighttime Spectacle**: Witness the breathtaking jacaranda trees illuminated in See Park, where the vibrant purple blossoms contrast beautifully against the night sky.

The Jacaranda Street Hiking adventure is not only a celebration of nature but also a deep dive into the rich history, culture, and community spirit of Grafton. This experience promises to be a feast for the senses and a memorable journey for all Venturer Scouts.

Ancillary Requirements

Catering

Breakfast x 2 (Sat / Sun)

- Pancakes
 - o Flour
 - o Milk
 - o Sugar
 - o Maple syrup
 - Honey
 - o Butter
 - o Cream
 - o Fruit
 - Strawberries
 - Banana
 - Blue Berries
- Bacon, eggs, toast
 - o Bacon
 - o Eggs
 - o Bread
 - o Strawberry, Apricot Jam
 - o Vegemite
 - o Tomato Sauce
 - o BBQ Sauce

Lunch x 2 (Sat / Sun)

- Cold meat / salad rolls
 - o Bread rolls
 - o Wraps
 - o Ham
 - o Chicken

- o Salami
- o Lettuce
- o Cumber
- o Beetroot
- o Carrots
- o Tomatos
- o Cheese
- o Mayonnaise

Dinner x 2 (Fri / Sat)

• Purchased at the 2 nighttime activities. Suggested budget of \$20 per night

Supper x 2 (Fri / Sat)

Snacks (Whole camp)

- Apples
- Bananas
- Pears
- Mandarins
- Watermelon

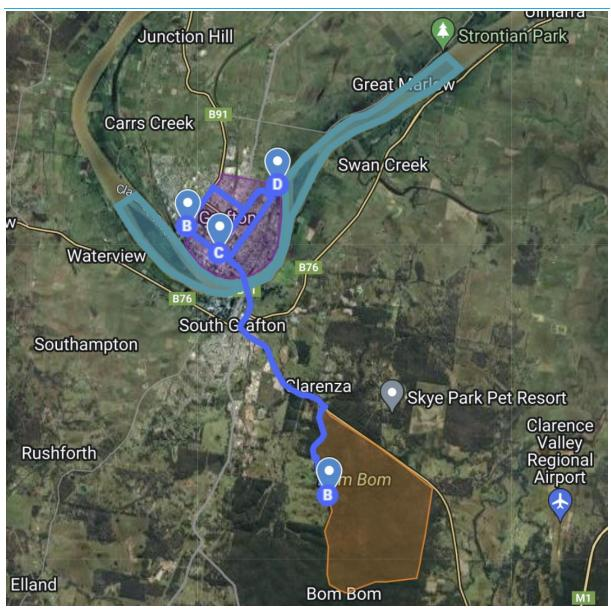
Transportation

The intent is for Friday and Saturday all travel will be foot. Sunday we will need to move all persons and equipment to BOM BOM state forest for activities there and camp conclusion. This will be accomplished by means of cars of those present at camp multiple trips may be required to completed this task.

Campsite



Location Overview



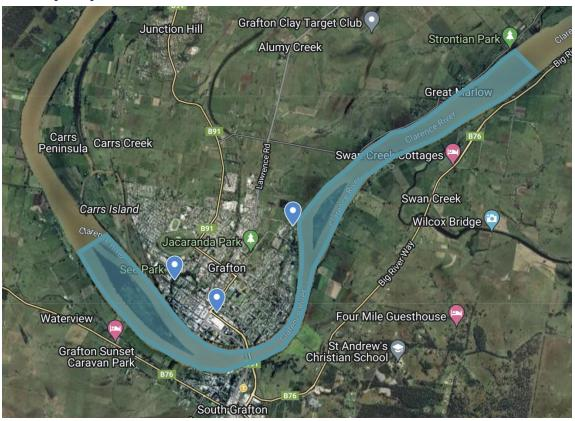
Detailed Planning

Adventurous activities

Canoeing

Venturers can choose to look at OAS Paddling – Canoeing – Stage 5.

Activity Map



Activity Supervision Requirements

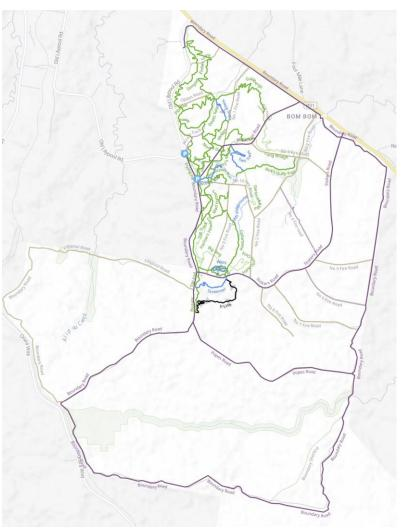
Activity leaders – Reece Luxton (Bundy) / Mathew Clarke (Dozer)

Paddling

All youth Advent	All youth Adventurous Activities must comply with "2 Deep" leadership			Direct Supervision			Indirect Supervision			Remote Supervision		
requirements and o	requirements and one leader must have a Certificate of Adult Appointment.			The AA Leader can supervise, guide and instruct directly within minutes.			The AA Leader is in the vicinity but is unable to intervene for up to one hour.			The AA Leader is not in the vicinity and is unable to intervene for between 1 and 12 hours.		
Activity Domain	Activity	Conditions	Minimum Participant Qualification	Minimum Adventurous Activity Leader Qualification	Approval Required	Minimum Participant Qualification	Minimum Adventurous Activity Leader Qualification	Approval Required	Minimum Participant Qualification	Minimum Adventurous Activity Leader Qualification	Approval Required	
(X)	Canoe	Flatwater areas such as small lakes, dams, rivers, and enclosed coastal areas in less than moderate wind conditions, where the current is less than one knot, within 400 metres of shore	None	Trained Participant (Canceing Flat Water)	Formation Leader	OAS Paddling Stage 3	Guide (Canoeing Flat Water)	Formation Leader	OAS Introductory Canoeing Stage 5	Guide (Canoeing Flat Water)	Regional Commissioner (Activities)	
)		Rivers and enclosed coastal areas, up to grade 1 or with currents up to three knots, and on large open bodies of water such as lakes or dams greater than 400 metres but less than 1 KM from shore	OAS Paddling Stage 3	Trained Participant (Canoeing Moving Water)	Formation Leader	OAS Introductory Canoeing Stage 4	Guide (Canoeing Moving Water)	Regional Commissioner (Activities)	OAS Intermediate Canoeing Stage 6	Guide (Canoeing Moving Water)	Regional Commissioner (Activities)	
		White water, up to Grade 2 Rivers	OAS Introductory Canoeing Stage 4	Guide (Canoeing White Water Grade 2)	Regional Commissioner (Activities)	Prohibited			Prohibited			
Daddian		White water, Grade 3 Rivers	OAS Intermediate White Water Canoeing Stage 7	Guide (Kayaking White Water Grade 3)	Regional Commissioner (Activities)	Prohibited			Prohibited			
Paddling	Kayak	Flatwater areas such as small lakes, dams, rivers, and enclosed coastal areas in less than moderate wind conditions, where the current is less than one knot, within 400 metres of shore	None	Trained Participant (Kayaking Flat Water)	Formation Leader	OAS Paddling Stage 3	Guide (Kayaking Flat Water)	Formation Leader	OAS Introductory Kayaking Stage 5	Guide (Kayaking Flat Water)	Regional Commissioner (Activities)	
		Rivers and enclosed coastal areas, up to grade 1 or with currents up to three knots, and on large open bodies of water such as lakes or dams greater than 400 metres but less than 1 KM from shore	OAS Paddling Stage 3	Trained Participant (Kayaking Moving Water)	Formation Leader	OAS Introductory Kayaking Stage 4	Guide (Kayaking Moving Water)	Regional Commissioner (Activities)	OAS Intermediate Kayaking Stage 6	Guide (Kayaking Moving Water)	Regional Commissioner (Activities)	
		White water, up to Grade 2 Rivers	OAS Introductory Kayaking Stage 4	Guide (Kayaking White Water Grade 2)	Regional Commissioner (Activities)	Prohibited				Prohibited		
		White water, Grade 3 Rivers	OAS Intermediate White Water Kayak Stage 7	Guide (Kayak White Water Grade 3)	Regional Commissioner (Activities)	Prohibited				Prohibited		

Mountain Bike Riding & Bushwalking

Activity Map



Activity Supervision Requirements

Activity leaders – Reece Luxton (Bundy) / Mathew Clarke (Dozer)

Cycling

All youth Advent	All youth Adventurous Activities must comply with "2 Deep" leadership			Direct Supervision			Indirect Supervision	1		Remote Supervision	
requirements and one leader must have a Certificate of Adult Appointment.			The AA Leader can supervise, guide and instruct directly within minutes.			The AA Leader is in the vicinity but is unable to intervene for up to one hour.			The AA Leader is not in the vicinity and is unable to intervene for between 1 and 12 hours.		
Activity Domain	Activity	Conditions	Minimum Participant Qualification	Minimum Adventurous Activity Leader Qualification	Approval Required	Minimum Participant Qualification	Minimum Adventurous Activity Leader Qualification	Approval Required	Minimum Participant Qualification	Minimum Adventurous Activity Leader Qualification	Approval Required
	On-Road	Cycle Paths, wide low gradient well graded fire trails, suburban, very easy (white) tracks	None	Scouting Adventure	Formation Leader	OAS Cycling Stage 3	Trained Participant Cycling On-Road or Off-Road Easy	Formation Leader	OAS Cycle Touring Stage 4	Guide Cycling On Road Easy	Regional Commissioner (Activities)
(Æ)		On Paths and Roads with Light Traffic and Easy Terrain, within 60 minutes of support	OAS Basic Cycling Stage 3	Trained Participant Cycling On-Road Easy	Formation Leader	OAS Introductory Cycle Stage 4	Trained Participant Cycling On-Road Easy	Regional Commissioner (Activities)	OAS Introductory Cycle Stage 4	Guide Cycling On Road Easy	Regional Commissioner (Activities)
		On-Road with Moderate Traffic and Moderate Terrain within 60 minutes of support	OAS Introductory Cycle Stage 4	Trained Participant Cycling On-Road Intermediate	Formation Leader	OAS Introductory Cycle Stage 5	Guide Cycling On- Road Intermediate	Regional Commissioner (Activities)	OAS Introductory Cycle Stage 5	Guide Cycling (On Road) Intermediate	Regional Commissioner (Activities)
Outline		On-Road, Moderate to Heavy Traffic, Moderate to Difficult Terrain within 60 minutes of support	OAS Cycle Touring Stage 6	Guide Cycling On- Road Intermediate	Regional Commissioner (Activities)		Prohibited			Prohibited	
Cycling	Off-Road	Off-Road, Easy Trails, Roads and Tracks with Minimal to no traffic, BMX tracks, within 60 minutes of support (Green)	None	Trained Participant Cycling Off-Road Easy	Formation Leader	OAS Mountain Biking Stage 4	Trained Participant Cycling Off-Road Easy	Regional Commissioner (Activities)	OAS Mountain Biking Stage 4	Guide Cycling Off- Road Easy	Regional Commissioner (Activities)
		Off-Road, Intermediate Trails, Roads and Tracks (Blue) within 60 mins of support	OAS Mountain Biking Stage 4	Trained Participant Off-Road Intermediate	Formation Leader	OAS Mountain Biking Stage 5	Guide Cycling Off- Road Intermediate	Regional Commissioner (Activities)	OAS Mountain Biking Stage 5	Guide Cycling Off- Road Intermediate	Regional Commissioner (Activities)
		Off-Road, Difficult Trails, Roads and Tracks (Black) within 60 minutes of support	OAS Mountain Biking Stage 6	Guide Cycling Off- Road Intermediate	Regional Commissioner (Activities)		Prohibited			Prohibited	
Any ride further than 60 minutes from Support Must hold Provide First Aid in Remote Location							ions (SISOFLD004)	,			

Street Hiking

Activity Map



Activity Supervision Requirements

Bushwalking

Dustiwarking											
	All youth Adventurous Activities must comply with "2 Deep" leadership			Direct Supervision		Indirect Supervision The AA Leader is in the vicinity but is unable to intervene for up to one			Remote Supervision The AA Leader is not in the vicinity and unable to intervene for between 1		
requirements and one leader must have a Certificate of Adult Appointment.			The AA Leader can supervise, guide and instruct directly within minutes.		The AA Leader is in the vicinity but is unable to intervene for up to one hour.			12 hours.			
Activity Domain	Activity	Conditions	Minimum Participant Qualification*	Minimum Adventurous Activity Leader Qualification	Approval Required	Minimum Participant Qualification*	Minimum Adventurous Activity Leader Qualification	Approval Required	Minimum Participant Qualification*	Minimum Adventurous Activity Leader Qualification	Approval Required
		Local Urban Areas or ovals/parks in residential areas or daytime Grade 1 bushwalk (not an Adventurous Activity, Operoo required beyond 2kms from hall)	None	Scouting Adventure or Safe Participant (Tracked Environments)	Formation Leader	Scout Section and above	Wood Badge	Formation Leader	Scout Section and above	Wood Badge	Formation Leader
	Simple Bushwalks (Tracked Environments)	Grades 2 to 3 daytime bushwalk; or Grade 1 to 2 night time; without overnight camping	None	Scouting Adventure or Safe Participant (Tracked Environments)	Formation Leader	OAS Bushwalking Stage 3	Trained Participant (Tracked Environments)	Formation Leader	OAS Bushwalking Stage 4	Guide (Tracked Environments)	Regional Commissioner (Activities)
		Grade 3 night time bushwalk with or without overnight camping or Grade 3 daytime bushwalk with overnight camping	None	Trained Participant (Tracked Environments)	Formation Leader	OAS Bushwalking Stage 3	Assistant Guide (Tracked Environments)	Formation Leader	OAS Bushwalking Stage 4	Guide (Tracked Environments)	Regional Commissioner (Activities)
Bushwalking	Intermediate	Grade 4 day or night time bushwalk with or without overnight camping	OAS Bushwalking Stage 3	Trained Participant (Difficult Tracked Environments)	Formation Leader	OAS Bushwalking Stage 4	Guide (Difficult Tracked Environments)	Regional Commissioner (Activities)	OAS Bushwalking Stage 4	Guide (Difficult Tracked Environments)	Regional Commissioner (Activities)
	Bushwalks (Difficult Tracked Environment)	Untracked within constrained area agreed by a Guide (Difficult Tracked) e.g. Rogaine, Training Course, Scout Hike, Dragonskin	OAS Bushwalking Stage 3	Trained Participant (Difficult Tracked Environments)	Regional Commissioner (Activities)	OAS Bushwalking Stage 4	Guide (Difficult Tracked Environments)	Regional Commissioner (Activities)		Not Applicable	
	Advanced Bushwalks (Extremely Difficult Tracked & Untracked Environments)	Grade 5 bushwalks	OAS Bushwalking Stage 4	Trained Participant (Extremely Difficult Tracked & Untracked Environments)	Regional Commissioner (Activities)	OAS Bushwalking Stage 4	Guide (Extremely Difficult Tracked & Untracked Environments)	Regional Commissioner (Activities)	OAS Bushwalking Stage 4	Guide (Extremely Difficult Tracked & Untracked Environments)	Regional Commissioner (Activities)
		Untracked environment bushwalks	OAS Bushwalking Stage 4	Guide (Extremely Difficult Tracked & Untracked Environments)	Regional Commissioner (Activities)	OAS Bushwalking Stage 5	Guide (Extremely Difficult Tracked & Untracked Environments)	Regional Commissioner (Activities)	OAS Bushwalking Stage 6	Guide (Extremely Difficult Tracked & Untracked Environments)	Regional Commissioner (Activities)
		Any bushwalk which requires entering flowing water with depth 50cm or greater			1	River Crossings Session	on Required (Cross rive	ers during bushwalks)			

90 YEARS IN BLOOM!

FRIDAY 18 OCTOBER | SUNDAY 3 NOVEMBER 2024





ILLUMINATE OPENING

JACARANDAS AT NIGHT

DONATION AT EVENT 18 OCT

THE NEW SCHOOL OF ARTS CHILDREN'S PARTY

FANCY DRESS | GAMES | PRIZES MINI PARTY BALLOT FOOD TRUCKS SAT

DONATION AT EVENT 19 OCT

JACARANDA BALL & GARDEN PARTY GRAFTON BARN - 6.00PM

LIVE ENTERTAINMENT DELICIOUS CATERING COOPERS BAR

TICKETED EVENT

BUNDJALUNG. RIVER DREAMING A DAY OF CULTURE

MARKET SQUARE - 10AM MARKETS | ENTERTAINMENT FOOD TRUCKS 25 OCT DONATION AT EVENT

CLARENCE CULTURE & DANCE SPECTACULAR
MARKET SQUARE - 7.00PM

ENTERTAINMENT

DONATION AT EVENT

THE NEW SCHOOL OF ARTS PARADE OF YOUTH & BANNER COMPETITION

FAMILY ENTERTAINMENT SAT 26 OCT

DONATION AT EVENT

JACARANDA BLOSSOM WINE & DINE LONG LUNCH GARDEN ST - SEE PARK - 12PM

LIVE ENTERTAINMENT GRAZING BOXES | COOPERS BAR

TICKETED EVENT

ACTION COACHES JACARANDA BUS TOUR

DEPARTS SEE PARK - 3PM

2 HOUR TOUR AROUND THE JACARANDA AVENUES & HISTORICAL LANDMARKS

TICKETED EVENT

NORTHERN PATHWAYS

ROYAL PARTY & SPONSORS

COCKTAIL EVENING

CATERED COCKTAIL PARTY

TICKETED EVENT

SOUTH GRAFTON BOWLING CLUB COUNTRY MORNING TEA

SOUTH GRAFTON BOWLING CLUB
1 WHARF ST SOUTH GRAFTON

ENTERTAINMENT

WESTLAWN ROYAL PARTY CROWNING

MARKET SQUARE - 7.30PM

ENTERTAINMENT FOOD TRUCKS COOPERS BAR

DONATION AT EVENT

LIVABLE RETROFEST

EVERYTHING 50s & 60s MARKET SQUARE - 10AM TO 4PM

ROCK'N'ROLL | PIN UP COMP CARS & BIKES | MARKETS
SUN FOOD TRUCKS | BAR
27 OCT DONATION AT EVENT

WHIDDON JACARANDA AFTERNOON TEA

CRJC - 1.30PM GUEST SPEAKER TBA мои TICKETED EVENT 28 OCT

CVCON | MUSICAVIVA WOMEN OF SONG MARKET SQUARE - 7.00PM

FIRST NATIONS CHORAL GROUP

FOOD TRUCKS | COOPERS BAR

DONATION AT EVENT

CVCON VALLEY SCHOOL'S ON SHOW MARKET SQUARE - 9.15AM

30 OCT

OCAL SCHOOLS PERFORMING FOOD TRUCKS WED

SKINNER ST SOUTH GRAFTON - 3PM

LIVE ENTERTAINMENT KIDS ACTIVITIES | FOOD TRUCKS DONATION AT EVENT

DONATION AT EVENT

THE NEW SCHOOL OF ARTS

CARNIVAL CAPERS

2GF & CLARENCE VALLEY FREE COMMUNITY

BREAKFAST MARKET SQUARE - 7AM

THU

31 OCT

FREE EVENT

JACARANDA THURSDAY

3 STAGES OF ENTERTAINMENT OVER 220 MARKET STALLS FOOD TRUCKS | RIDES COOPERS BAR FROM 11AM CLOCKTOWER HOTEL AFTER PARTY 3PM DONATION AT EVENT

FRI 1 NOV

TUE

29 OCT

ENJOY THE MAGICAL VIEWS OF THE CLARENCE RIVER TICKETED EVENT VENETIAN CARNIVAL MEMORIAL PARK - 6PM

SHOWCASE OF LOCAL TALENT FOOD TRUCKS COOPERS BAR

DONATION AT EVENT

FIREWORKS

MEMORIAL PARK - 9PM FOLLOWED BY AFTER PARTY AT THE CROWN HOTEL LIVE MUSIC

DONATION AT EVENT

MIDCOAST FAMILY DAY CARE BABIES GALORE COMPETITION

REGISTER BABIES AT EVENT 0 TO 24 MONTHS FOOD TRUCKS 2 NOV DONATION AT EVENT

CLOCKTOWER HOTEL SPLASH OF TARTAN PIPE BANDS & JACARANDA HIGHLAND DANCERS

FOOD TRUCKS LICENSED BAR DONATION AT EVENT GRAFTON CYCLE CLUB JACARANDA CRITERIUM

BICYCLE RACE ON CLOSED CIRCUIT

TICKETED EVENT TO COMPETE FREE SPECTATOR EVENT

NEWCASTLE PERMANENT JACARANDA FLOAT PROCESSION

FOOD TRUCKS COOPERS BAR IN MARKET SQUARE

DONATION AT EVENT

KINDRED CARE

PARTY IN THE PARK MARKET SQUARE - 7PM (AFTER THE FLOAT PROCESSION)

LIVE ENTERTAINMENT FOOD TRUCKS COOPERS BAR

DONATION AT EVENT

MACKILLOP FAMILY SERVICES JACARANDA RUNNING FESTIVAL

NU2 AND ON THE BANKS OF THE CLARENCE 3 NOV TICKETED EVENT

MERCHANDISE & INFORMATION STORE

SAT 9AM - 4PM SUN 10AM - 2PM FRIDAY 18 OCTOBER TO SATURDAY 9 NOVEMBI

JACA HQ

JACARANDAS AT NIGHT

SEE PARK | FREE EVENT NIGHTLY - 7.30PM TO 10.30PM FRIDAY 18 OCTOBER TO FRIDAY 8 NOVEMBER ENTERTAINMENT, FOOD & BAR ON THUR, FRI & SAT EVENINGS 6.00PM - 8.00PM

ILLUMINATE

ACTION COACHES JACARANDA CITY TOURS

TOUR S
TOUR OF JACARANDA AVENUES,
LAND MARKS AND SEE PARK
OPERATES DAILY | 10AM - 4PM
FRI 25/10 TO SAT 2/11
DONATION ON BUS

HOP ON - HOP OFF BUS

90 YEARS OF HISTORY PRINCE & SKINNER STREETS **ROYAL WALK OF FAME**

TAKE A STOLL DOWN TO VIEW ALL THE PAST QUEENS, AMBASSADOR & KING OF THE GRAFTON JACARANDA FESTIVAL

ROYAL WALK OF FAME

Routine

Friday 1st Nov

Time	Activity
12:00 – 17:00	Post in and setup up campsite
17:10 – 18:00	Opening Parade / Hike to Memorial Park (3.4km)
18:00 – 21:00	VENETIAN CARNIVAL
21:00 – 22:10	Fireworks / Hike to Grafton Scout Hall
22:10 – 22:30	Supper / Lights outs

Saturday 2nd Nov

Time	Activity
07:00 – 08:00	Breakfast
08:00 – 08:30	Game
08:30 - 11:30	Canoeing Session 1
11:30 – 13:00	Lunch
13:00 – 16:00	Canoeing Session 2
16:00 – 17:00	Prep for Jacaranda Floats
17:00 – 19:00	Jacaranda Street procession
19:00 – 21:00	Party in the Park
21:00 – 21:30	Hike to Grafton Scout Hall
21:30 – 22:30	Supper / Lights outs

Sunday 3rd Nov

Time	Activity
07:00 – 08:00	Breakfast / Pack Lunch
08:00 – 09:00	Secure camp / Pack down tents
09:00 – 10:00	Transport to Bom Bom
10:00 – 14:00	Mountain Bike Riding
14:00 – 14:30	Closing Parade / Pickup at Bom Bom
	State Forest

Packing list

Tents (Organise with your group if needed)
Bedding (Mats, Sleeping bags, Pillows)
Toiletries (Toothbrush, Toothpaste, deodorant, soap)
Towel
Swimmers
Shoes for walking
Shoes for Watercraft (canoeing)
Day pack
☐ Hats
Clothing for the weekend
Underwear
Socks

Tide Information

November 2024

	Time	m		Time	m		Time	m
FR	0226 0850 1514 2108	1.67 0.43		0551 1147 1759		SA		1.47
SA	0255 0922 1551 2145	1.71 0.41	13 WE	0021 0640 1249 1855	0.41	SU	1600	1.40
SU	0325 0955 1630 2225	1.73 0.41	14 TH	1348	0.31	MO	0507 1057 1658 2324	1.37
MO	0358 1030 1711 2306	1.74 0.42		0149 0814 1445 2044	0.23	TU	0552 1159 1750	

Climate Information

Grafton NSW

Weather averages

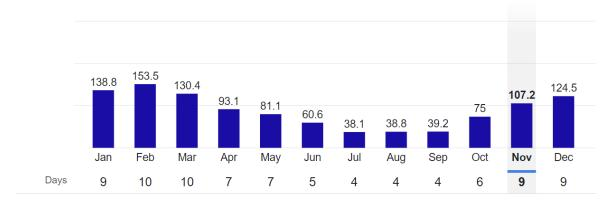
Overview Graphs

Temperatures (°C)

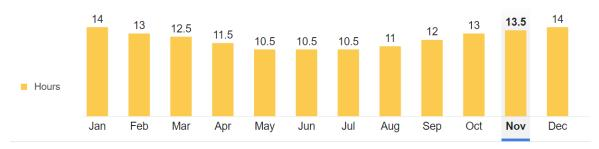


•

Rainfall (millimetres)



Daylight



Source: NOAA

References

What activities can I run

Scouts NSW: Plan An Activity

Grafton Climate information

<u>Trailforks</u>

Jacaranda Festival